



Article

Evaluating Nature-Based Solutions for Water Management in Peri-Urban Areas

Sarah E. Hale ^{1,*}, Loretta von der Tann ¹, Alanna J. Rebelo ^{2,3}, Karen J. Esler ³, Ana Paula Morais de Lima ^{4,5}, Aline F. Rodrigues ^{4,5}, Agnieszka Ewa Latawiec ^{4,5,6,7}, Nancy Andrea Ramírez-Agudelo ⁸, Elisabet Roca Bosch ⁸, Lina Suleiman ⁹, Nandita Singh ¹⁰ and Amy M. P. Oen ¹

- ¹ Norwegian Geotechnical Institute (NGI), Ullevål Stadion, P.O. Box 3930, N-0806 Oslo, Norway
- ² Agricultural Research Council, Natural Resources and Engineering, Water Science Unit, Cedara 3245, South Africa
- ³ Department of Conservation Ecology & Entomology, Stellenbosch University, Private Bag x1, Matieland 7602, South Africa
- ⁴ International Institute for Sustainability, R. Dona Castorina 124, Rio de Janeiro 22460-320, Brazil
- Department of Geography and Environment/Rio Conservation and Sustainability Science Centre, Pontifical Catholic University of Rio de Janeiro, R. Marquês de São Vicente, 225-Gávea, Rio de Janeiro 22451-000, Brazil
- ⁶ Faculty of Mechanical Engineering, Opole University of Technology, ul. St, Stanisława Mikołajczyka 5, 45-271 Opole, Poland
- Norwich Research Park, University of East Anglia, Norwich NR4 7TJ, UK
- Institute for Sustainability Science and Technology, Universitat Politècnica de Catalunya, Jordi Girona 1-3, 08034 Barcelona, Spain
- Department of Urban Planning and Environment, School of Architecture and the Built Environment, KTH, Royal Institute of Technology, 10044 Stockholm, Sweden
- School of Natural Sciences, Technology and Environmental Studies, Södertörn University, 141 89 Stockholm, Sweden
- * Correspondence: sarah.hale@ngi.no

Abstract: The term nature-based solutions (NBS) has gained traction in recent years and has been applied in many settings. There are few comprehensive assessment frameworks available that can guide NBS planning and implementation while at the same time capturing the short- and long-term impacts and benefits of the NBS. Here a recently presented framework, which builds on the theory of change and was developed to assess NBS at different phases of the project cycle, was applied to seven diverse case studies. The case studies addressed water quality and quantity issues in peri-urban areas across the global north and south. Framework indicators covering the sustainability dimensions (environmental, social and economic) were assessed at three stages of the framework: context, process and results. The work sought to investigate the following research objectives: (1) Can this framework be robust and yet flexible enough to be applied across a diverse selection of NBS projects that are at different phases of the project cycle and address different kinds of water challenges within varied ecological, social and economic contexts? (2) Is it possible to draw generalisations from a comparative analysis of the application of the framework to the case studies? Results showed that the framework was able to be applied to the case studies; however, their diversity showed that NBS projects designed in one context, for a specific purpose in a specific location, can not necessarily be transferred easily to another location. There were several process-based indicators that were universally significant for the case studies, including expertise, skills and knowledge of the involved actors, roles and responsibilities of involved actors and political support. The result-based indicators were case studyspecific when environmental indicators were case study-specific, and important social indicators were environmental identity and recreational values. Overall, the use of the framework benefits the recognition of the implementation's advances, such as the change in context, the processes in place and the results obtained.

Keywords: peri-urban; case study; indicators; environmental; social; economic



Citation: Hale, S.E.; Tann, L.v.d.; Rebelo, A.J.; Esler, K.J.; de Lima, A.P.M.; Rodrigues, A.F.; Latawiec, A.E.; Ramírez-Agudelo, N.A.; Bosch, E.R.; Suleiman, L.; et al. Evaluating Nature-Based Solutions for Water Management in Peri-Urban Areas. Water 2023, 15, 893. https://doi.org/ 10.3390/w15050893

Academic Editor: Oz Sahin

Received: 3 February 2023 Revised: 17 February 2023 Accepted: 20 February 2023 Published: 25 February 2023



Copyright: © 2023 by the authors. Licensee MDPI, Basel, Switzerland. This article is an open access article distributed under the terms and conditions of the Creative Commons Attribution (CC BY) license (https://creativecommons.org/licenses/by/4.0/).

Water 2023, 15, 893 2 of 29

1. Introduction

Against the backdrop of global challenges such as climate change and ongoing urbanisation, nature-based solutions (NBS) have emerged as systemic interventions that, inspired and supported by nature and adapted to their local setting, contribute to both sustainability and resilience [1]. The use of the term "solutions" in NBS suggests that these interventions respond to a problem, or something perceived as such. "Nature based" describes the fact that they draw on natural processes in contrast to grey or built solutions. By stating that interventions need to be systemic, the European Commission highlights that any intervention will necessarily impact a larger socio-ecological system. In cases where interdependencies between different challenges and our responses to them are not identified, unintended consequences may arise [2]. Recognising these interdependencies, on the other hand, can facilitate interventions that result in multiple benefits beyond the initial purpose they were designed to respond to. These "co-benefits for health, the economy, society and the environment" [1] have become a guiding feature of NBS [3]. Considering co-benefits thus emphasises the systemic nature of the respective interventions, highlighting that each intervention will necessarily have multiple impacts. A systems approach is needed to design and evaluate NBS so that lasting benefits to nature, including biodiversity and society, are realised.

The establishment of NBS as an umbrella concept has its roots in research primarily related to urban challenges [4]. The concept is also inherently related to other established concepts such as ecosystem-based adaptation (EbA), ecological infrastructure (EI) [5] and green infrastructure (GI) [2], and in recent years many worldwide organisations have embraced NBS as an integrated approach that addresses a wide variety of challenges. The Intergovernmental Panel on Climate Change included the term in their recent report on impacts, adaptation and vulnerability as an innovative idea that can "expand the climate solution space" but added a few words of caution related to NBS being construed as providing a stand-alone solution to climate change as well as to the use of NBS for large-scale conversion of land use [6].

Several authors have expressed the need for a comprehensive assessment framework that can guide NBS planning and implementation while at the same time capturing the short- and long-term impacts and benefits of the NBS [7–10]. These authors emphasise that such a framework should provide a basis for comparison between, and for learning from, different case studies and ultimately could be used to increase confidence in NBS [7,8]. Many frameworks that have been suggested in the literature address different project phases [9] or specific areas of concern, such as climate-proofing of NBS [7] or circularity challenges [10]. Recent evaluation frameworks [7,8] use the Theory of Change (ToC) to address challenges of prioritisation and increase understanding of impacts for particular case studies. ToC builds on backcasting, a planning methodology which begins with a vision of the future [11]. Somewhat inverse to the idea of forecasting that starts with a description of the present and then analyses what changes specific interventions might bring about, backcasting starts from a description of the desired future. It then explores what specific steps need to be taken in the short or mid-term for the desired future scenario to materialise [12]. Through backcasting, causal pathways or result chains can be traced that lead to the desired change and which help to identify necessary actions for moving from the current situation to an intended outcome [13]. For a specific project, the development of a ToC can provide a concrete method to identify desired outcomes and ways to achieve them and take into consideration the wider context of the intervention. The ToC has been used under different contexts; however, a vast resource database has been built by the United States Agency for International Development, including a workbook and examples [14].

Two of the main objectives of NBS are that they address societal challenges and that they provide multiple benefits beyond their primary purpose [15]. To evaluate whether these objectives are met, specific indicators need to be formulated such that baselines can be established and the performance of a specific NBS can then be measured at a later stage. Applying a ToC approach can support this formulation and the development of

Water 2023, 15, 893 3 of 29

evaluation and monitoring schemes by making expected outcomes and impacts explicit [16]. Few authors have used ToC in the development and evaluation of NBS. One example, the Connecting Nature Impact Assessment Framework [8], aims to create a joint vision between different stakeholders, map different viewpoints of how NBS could contribute to this vision and select specific indicators that can be measured to monitor the impact of NBS. Calliari et al. [7] do not mention ToC, but apply systems analysis and backcasting to map out the overall objective of the NBS based on the current situation, external factors that might influence the desired future and different intervention alternatives that could contribute to reaching the defined objectives. Arlati et al. [17] describe how developing a ToC guided the process of co-designing NBS interventions in Hamburg, particularly for moving from an initial problem understanding to the formulation of a shared understanding of objectives. All three examples emphasise the ToC or backcasting as a valid methodology to capture the transformation of an area or community that a specific NBS is expected to bring forth over the long term.

The current paper presents the application of a novel framework recently developed by de Lima et al. This framework, which also builds on the ToC, was developed as a comprehensive, adaptive framework which can be applied to assess NBS at different phases of the project cycle, namely, planning, implementation, monitoring and evaluation phases. The framework can be used to show if, or how, the NBS resulted in medium and/or long-term changes. The context within which the framework can be applied is wide, and includes different water management scenarios in different contexts [18].

The above framework was developed within the scope of a project called 'NATWIP: Nature based solutions for Water Management in the Peri-Urban' (http://www.natwip.solutions/accessed on 15 December 2022), where it was further applied to assess various NBS case studies concerning water management in peri-urban areas. Peri-urban areas are transition zones between cities and their rural surroundings. They are located in between, and generally in close proximity to, both an urban environment dominated by infrastructure and high-density residential areas and a more natural environment, such as a forest [19] or agricultural landscapes. Peri-urban areas provide a range of ecosystem services (ES) to the city and, owing to vast and rapid urban development, are often in a dynamic transition process [20]. Yet, peri-urban areas often have smaller populations compared to urban areas, and therefore finance for NBS and their governance can be weaker than in the large urban hubs [21]. In addition, the complex setting of peri-urban areas also implicates uncertainties that need to be met with comprehensive communication, monitoring and accounting of the delivered benefits [4].

This paper aims to build knowledge based on the application of the de Lima et al. [18] NBS assessment framework for seven case studies from across the world. The research aimed to address two basic research questions: (1) Is this framework robust yet flexible enough to be applied across a diverse selection of NBS projects that are at different phases of the project cycle and address different kinds of water challenges within varied ecological, social and economic contexts? (2) What generalisations can be drawn from a comparative analysis of the application of the framework to diverse case studies regarding planning, designing, implementing, monitoring and evaluating NBS? The case studies presented in this work span five countries and different phases of the project cycle, from planning to evaluation. For all the case studies, the framework was applied either retrospectively, meaning that the NBS had already been implemented, or it was applied to the NBS project at a specific project phase. This work builds on previous studies and moves the scientific field further through the following novel aspects; the use of a framework rooted in ToC, the application of this framework to seven very diverse case studies, and the methodological freedom in the assessment of indicators.

2. Materials and Methods

This study comprised the application of the de Lima et al. framework [18] on case studies based on water-related challenges in peri-urban areas. Towards this end, local

Water 2023, 15, 893 4 of 29

researchers with different disciplinary backgrounds applied the framework to seven case studies (all in peri-urban areas) in five countries, addressing various water challenges to obtain the dataset used in this work.

2.1. The Framework

The framework developed by de Lima et al. [18] is composed of three stages to assess the context, the NBS implementation process and the results. For each stage (hereafter: context, process and results), the framework guides the case study description and the development of indicators. Figure 1 provides a schematic of the stages of the framework showing how they fit together with the project phases, indicators and steps taken in the actual application of the framework to the case studies. Predefined indicators are grouped into the three dimensions of sustainability: environmental, economic and social indicators. When the original list of indicators was being developed, a screening process was carried out to establish where data could be collected for each of the case studies. Those areas where the greatest amount of data (both qualitative and quantitative) could be collected across the case studies then became the focus of further indicator development. In accordance with the ToC, the framework allows for the development of additional categories and indicators that describe the intended future outcome(s) for each specific case study the framework is applied to.

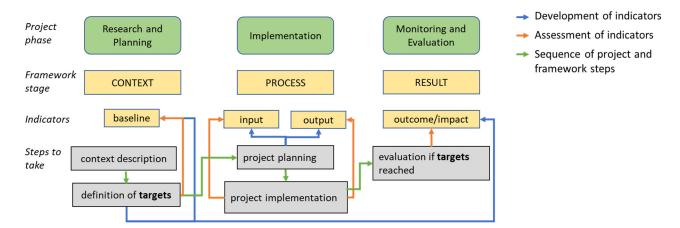


Figure 1. The figure shows the way in which the project phases, framework stages and indicators fit together, as well as the steps that are taken when applying the framework. The ToC is reflected in the way the framework was developed and subsequently applied.

The first stage of the framework, the context, serves to provide a wider description of the environmental and socio-economic setting the NBS is situated in and responds to. The description of the context may include many aspects, such as household income, property value or water treatment costs. In this stage, targets can also be defined that describe the desired outcome of the project. To facilitate the evaluation of these targets, outcome indicators need to be developed. If these indicators require comparison to the status before the project, the same indicators should be evaluated as a baseline in the context stage.

For the implementation stage of the framework, covering the detailed project planning and implementation, process-based indicators, describing inputs and outputs of the project are developed and assessed to evaluate the NBS. The input indicators are used to quantify and qualify the resources invested in the project, for example, number of seedlings planted, number of green roofs implemented and campaigns that are launched to support the socio-cultural values within NBS. The output indicators are used to describe and quantify direct short-term results that arise as a result of the NBS [22], for example, the area of alien trees cleared or the quantifiable area of artificial wetlands created (Table 1).

Water **2023**, 15, 893 5 of 29

Table 1. Process indicators developed for the framework proposed by de Lima et al., 2022.

Dimension	Category	Input/Output Indicators
		Number of seedlings planted
		Number of green roofs implemented
		Number of roads recovered
		Area that received the green and blue infrastructure
		Rate of plants planted survival
		Area of alien trees cleared
		Area of active rehabilitation
		Number of propagules planted
		Number of pipes installed
		Greywater water disposal points constructed
		Vertical wetlands constructed
		Tree gardens (water filtering sites) constructed
		Stormwater management (improved road surface with permeable paving)
		Collection and separation of household solid waste in wheelie bins
F	Tatanantan	(compostables, recyclables, non-recyclables)
Environmental	Intervention	Fabrication of ecomachines (which are water treatment systems using plants
		and microbes most often housed in a greenhouse)
		Number of water harvesting structures created and/or restored (e.g., lake,
		pond, tank)
		Number and types of watershed structures created and/or restored
		Number and area of encroachment cleared from water harvesting structures
		and their network
		Number and types of nature-based wastewater treatment units installed
		and/or renovated
		Location of intervention—individual property or community level
		Wetlands
		Permeable paving
		Water harvesting structures and their network
		Infiltration facilities
		Other
		Driving forces for the NBS project
Social governance	Project Management	The design of NBS
Social governance	1 Toject Management	Expertise, skills and knowledge of the involved actors
		Personal values and attributes that facilitate the NBS process
		Roles and responsibilities of involved actors
Social governance	Governance	Power
Social governance	Governance	Societal groups' role in the NBS at the different phases of planning cycle and
		whether it is top-down or bottom-up
		Political support and commitment to driving, planning and implementation of
Social governance	Political support	the NBS
0		Political support and commitment after implementation of the NBS—in
		maintenance, monitoring, evaluation phases
		Identified societal/cultural values that are incorporated in the planning and
		designing of NBS
		Activities/campaigns that are launched to support the socio-cultural
0 1	Cultural awareness or	approach/values within NBS
Social governance	education	Identified local knowledge that is incorporated in the planning and designing
		of NBS
		Identified awareness and educational programs for system users and relevant
		societal groups that are associated with the planning cycle processes of
		the NBS
		Conflictual/tension/collaborative interaction among actors involved
Social governance	Working culture	Co-design
00.000		Joint and integrated authorship of NBS
.	D. 1	Single/divided ownership of NBS
Economic	Risk	Non-secure financing
Economic	Benefit	Possibility for co-financing from other sources

Water 2023, 15, 893 6 of 29

Table 1. Cont.

Dimension	Category	Input/Output Indicators
Economic	Financial Cumpout	Who pays
Economic	Financial Support	What kind of costs are supported Business model to support private involvement
Technical	Learning	Integrating the learning outcomes by actors involved and their representative organisations for adjustment of NBS, standardisation, producing guidelines, etc. Integrating the learning outcomes by actors involved and their representative organisations for adjustment of NBS in the existing NBS or new NBS
Technical	Challenges	Recommendations by community members Challenges like technical uncertainty, hydrology, soil, geology, lack of technical expertise, lack of space or space optimisation

For the results stage, result-based indicators are developed to support the evaluation and monitoring of the NBS following implementation. These indicators are used to assess whether the planned NBS results in the desired outcome and impact and whether the indicators capture benefits and longer-term challenges that might not have been foreseen (Table 2). They focus on medium- and long-term results and include aspects such as water quality change, which can be quantified by the concentration of pollutants and saved costs associated with water treatment. The result indicators should ideally be developed during the research and planning phase so that baselines can be established and the project assessed against the expectations project participants had at the beginning of the project. They also include information about the wider long-term results and changes promoted by the NBS, which can be more difficult to place a value on. Results can be assessed at several time points and over longer time periods to monitor the project impact, given that the measured indicators might continue changing over different timescales.

Table 2. Results indicators developed for the framework proposed by de Lima et al., 2022.

Dimension	Category	Outcome/Impact Indicators
		Environmental identity
Social	Cultural	Recreational values
		Cultural values and practices
Social	Health and well-being	Effects of water quality
Social	Health and Well-Deling	Effects of water supply
		Equitable water access for daily use
	Improving water-related social values and	Water availability for different productive uses
Social	services	Gender equity
	services	Crime
		Social cohesion
Social	Social learning and institutionalisation	Policies related to NBS
Social	Threats identified	Lack of legislation, absence from the state
Social	Opportunities identified	Labour, participatory community
		Recreational use
		Aesthetic improvement
		Social/cultural values for ecosystems and biodiversity
		Spiritual, symbolic and other interactions with natural
		environment
		Tourism (aquatic, farm, Forest)
		Amount of standing water
	Measures (qualitative/quantitative) showing	Depth to groundwater
Environmental	improvement (augmentation) of water	Water Table Level
Environmental	quantity (groundwater, surface water)	Number of springs recharged
	quantity (groundwater, surface water)	Streamflow improved/revived
		Other surface water bodies revived, e.g., pond, lake
		Streamflow variation
		Reduction in groundwater abstraction for human use
		Soil moisture (green water improvement)
		Increased water availability
		Improved groundwater quality
		Sediment load

Water **2023**, 15, 893 7 of 29

 Table 2. Cont.

Dimension	Category	Outcome/Impact Indicators
		Turbidity
		Dissolved oxygen concentration
		Nutrient (N, P) concentration
		Cyanobacteria bloom events Biochemical Oxygen Demand (BOD)
		Total coliforms
		Total nitrogen (Kjehldahl N)
		Nitrates
		Nitrite
		Nitrate & Nitrite combined
		Ammonium
		Dissolved inorganic phosphate (PID)
		Total dissolved phosphates (PTD)
		Heavy metals (Nickel (Ni), Lead (Pb), Zinc (Zn))
		Pesticides: Chlorpyrifos μg/L, Diazinon (ng/L), PCE (μg/L), TCE (μg/L)
		Dissolved organic carbon (DOC) Dissolved inorganic carbon (DIC)
		pH
		Cations SUM(cations): (sodium (Na), calcium (Ca), potassium (K),
		magnesium (Mg))
	Measures (qualitative/quantitative) showing	Anions SUM(anions): (carbonates (CO3), bicarbonates (HCO3), chlorides
Environmental	improvement/maintaining of water quality of	(Cl), Sulfates (SO4), nitrates (NO3))
	both surface and groundwater	Total hardness
		Chlorophyll
		Oils and greases
		Salinity: Sodium (Na), Potassium (K), Chlorides (Cl), Sulfates (SO4),
		Electric conductivity (20 °C) Electric conductivity (field)"
		Alkalinity: Bicarbonates (HCO3), Calcium (Ca), Magnesium (Mg),
		Sodium (Na), Potassium (K)
		Presence of aquatic macrophytes
		Hormones
		Antibiotics
		Surfactants
		Chemical Oxygen Demand (COD)
		Escherichia coli
		Virus Salmonella
		Electric conductivity
		Phytoplankton Algae
		Colour
		Biotic Indices of Environmental Quality (IBI)
		Total Suspended solids
Environmental	Soil Regulation and Maintenance Services	Soil Permeability
Litvirorimentar	Son Regulation and Maintenance Services	Erosion prevention (% bare ground)
		Food
		Water Provisioning
		Materials
		Energy Genetic
		Medicinal
		Ornamental
		Water Purification
		Water Regulation
		Air Quality Maintenance
Environmental	Ecosystem Services	Soil Quality Maintenance
		Soil Retention
		Climate Regulation
		Pollination Life Cycle Maintenance
		Life Cycle Maintenance Biological Control
		Recreation
		Science & Education
		Heritage
		Aesthetic
		Aesthetic

Water 2023, 15, 893 8 of 29

Table 2. Cont.

Dimension	Category	Outcome/Impact Indicators			
		Diversity Index			
		Composition—aquatic and terrestrial species			
		Presence of bioindicators species—fauna and flora			
Environmental	Enhancing or conserving biodiversity	Habitat Connectivity (unitless)			
Environmental	Entraining of conserving blouversity	Aquatic species richness			
		Percentage of cover native vegetation			
		Benthic organisms			
		Percentage of Invasive exotic vegetation			
		Income-generating activities created directly/indirectly			
Economic	Income and jobs	Jobs created directly/indirectly			
ECOHOITIC	friconte and jobs	Property value			
		Household income			
		Water treatment costs			
Economic	Avoided costs	Fertilizers costs			
ECOHOITHC	Avoided costs	Water supply costs			
		Irrigation costs			

2.2. Case Studies

The case studies are located in Brazil, Norway, South Africa (two case studies), Spain and Sweden (two case studies) [18], and with this geographical scale include both the Global South and Global North. The Norwegian case study is in the research and development and planning phases, the two Swedish case studies are in the planning or construction and implementation phases, and the Spanish, Brazilian and both South African case studies are in the monitoring and evaluation phases. The case studies represent a divergent mixture of NBS for water management focused on issues such as water excess, water shortage and water quality (Figure 2).

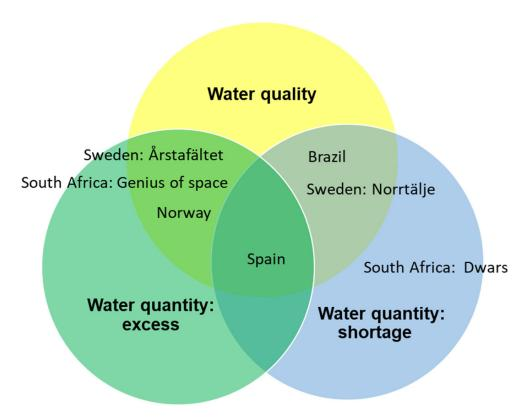


Figure 2. The case studies grouped according to whether the NBS addresses water quality, water excess or water shortage problems.

Water 2023, 15, 893 9 of 29

The NBS that were planned, under consideration or implemented in the case studies included a planned river opening with landscape alteration and leachate treatment, a riverside park and constructed wetlands, water ponds integrated into a city park, the restoration and conservation of degraded land and native vegetation, respectively, establishing tree gardens and riparian rehabilitation. Detailed descriptions of each case study can be found in previous publications [4,23–28] and in NATWIP project case study briefs (http://www.natwip.solutions/Pages/publications.html (accessed on 7 January 2023)). A description of the case studies can be found below.

2.2.1. Brazil—Water and Forest Producers Project

In 2009, the Water and Forest Producers Project in Rio Claro, Rio de Janeiro State began, with the aim of improving the quality and quantity of water in a stretch of the Guandu River basin. The river basin is a vital source of drinking water for 12 million people. The Water and Forest Producers Project was designed as a tool for environmental management, and the NBS used in the program were twofold: forest conservation and restoration; and payment for ecosystem services to improve water quality and quantity in the basin. In the first five years of project operation, USD 1.6 million was invested. In total, 4562 hectares of conservation areas and 564 hectares of restored area are now included in the follow-up monitoring, which is supported by 70 rural landowners [29–34].

2.2.2. Norway—Kjørbekk Stream

Kjørbekk stream is located in the Skien municipality, Norway, and is 4 km long. The water in the Kjørbekk stream is led into a pipe that was constructed in the 1960s, and then travels via the pipe system to the Skien River. The piped system is buried up to 15 m deep and, in certain places, is buried under two disused landfills that received mixed waste and that do not have bottom membranes. The main challenge at the site is related to the possibility of excess surface water resulting from increases in precipitation caused by climate change, or stream water leaking from the ageing pipe infrastructure, coming into contact with waste in the disused landfills, and being contaminated. The case study is in the planning phase where NBS are being considered as part of a strategy to open up the buried stream. More details about this case study can be found in Hale et al. [23].

2.2.3. Spain—Besòs River

The Spanish case study is located in the Besòs River, Barcelona. The project was initiated in response to poor water quality (and general degradation) and problems with water quantity in the river [35]. Water quality was impaired in the river due to industrial pollution, and water quantity issues were seen with both a shortage due to extraction and an excess due to flooding caused by heavy rainfall events [36]. The surrounding Metropolitan area has a higher concentration of socially vulnerable inhabitants, with a much lower income, compared to Barcelona city [37]. The large-scale restoration project began in 1996 in order to address these issues as well as open up the river's banks for passive recreational activities. The restoration project included two types of NBS, namely constructed wetlands and a riverside park. The constructed wetlands were used to improve water quality in the lower river basin by removing phosphorus through natural depuration. The riverside park is 9 km long and combines urban and natural landscapes via blue green infrastructure. The park has become an area of high multifunctionality, providing opportunities for relaxation and as a meeting space, integrating different municipalities at the metropolitan level. This approach is explained by the leadership of the Consorci Besòs, a technical support consortium that promoted "The Agenda Besòs", a shared and agreed-upon action strategy between the five municipalities comprising the end of the Besòs river axis [38].

Water 2023, 15, 893 10 of 29

2.2.4. South Africa—Genius of SPACE (Systems for People's Access to a Clean Environment)

Langrug is a relatively recently formed and continuously expanding informal settlement (slum) near Franschhoek, South Africa [39]. The Stiebeuel River drains the Langrug Catchment (about 4.37 km²) and enters the Berg River, which is an important agricultural river for the Western Cape (predominantly winter wheat, vineyards and fruit) entering the sea at the Velddrif Estuary (St Helena Bay), supporting important fisheries [40]. The settlement suffers from several problems, including the accumulation of wastewater and solid waste in its streets due to lack of service provision and sewerage and localised flooding. These factors combined increase the risk of disease and other associated health issues [41]. The problems in Langrug result in eutrophication and pollution of the Berg River, which creates further problems for agriculture downstream, especially in relation to import standards of overseas trading partners [42]. The Genius of SPACE project used a number of NBS to attempt to treat and manage wastewater and greywater entering the storm water system, to manage solid waste, to empower local community members and to improve the living conditions and promote social upliftment [43–46]. The NBS used were the installation of 27 greywater disposal points to manage greywater run-off, the installation of underground wastewater pipes to reduce local flood risk and storm water management and the establishment of 15 tree gardens for water infiltration [47].

2.2.5. South Africa—Dwars River

The Dwars River is a tributary of the Berg River in the Western Cape, South Africa. The area suffers from an infestation of the riparian zone by invasive alien trees and weeds, which consume a lot of water relative to the indigenous vegetation and thus reduce water supply, increase fire risk and negatively impact biodiversity [48,49]. The NBS that has been implemented to manage the infestation includes clearing invasive alien trees from the riparian zone and active rehabilitation via planting indigenous riparian vegetation [24]. Running parallel to the NBS was a scheme to engage the community, where employment opportunities were created through this rehabilitation programme, a recycling scheme was set up and a native tree growing program was trialled [27].

2.2.6. Sweden—Årstafältet

Årstafältet is a large, open grass field located in a suburb in southern Stockholm, Sweden, where an NBS project encompassing several solutions spanning the planning, design and construction project phases is being carried out. Initially, a water dam or pond, a distribution ditch and a small stream "valla" were constructed that were planned to be integrated into a landscape park for purifying run-off water from the surroundings, thus restoring the natural water flow and maintaining the ecological value of the grass field [50]. However, due to the huge housing demand, the landscape plan was altered towards urbanising the area and constructing residential buildings. The new plan, 'New Arstafältet', replaced the landscape plan but was substantially challenged by civic groups' opposition and appeals [25]. In the new plan, the city decided to capitalise on existing NBS. It has enlarged the water pond and redesigned the "valla" stream into three water ponds, integrating them into a city park. Furthermore, the city extended the existing NBS to include rainfall management parks, open ditches, trees being planted along roads, green rooves and courtyards, swales (shallow channels), allotment gardens and deciduous forests. These NBS run in parallel with plans to urbanise the area in order to counterbalance the negative effects of the desired urban development. However, the planning and construction of the NBS, mainly the water ponds, have been greatly challenged by technical uncertainties, high cost and investments and contestation over roles of actors in planning and design, financing issues, ownership, division of responsibilities for maintaining NBS, but also the very dynamic and long-term planning process that is exposed to contingencies and change. Water 2023, 15, 893 11 of 29

2.2.7. Sweden—Norrtälje

Norrtälje is a municipality in the Stockholm Archipelago—the second-largest one in the Baltic Sea. The municipality has the largest number of summer cottages (13,900), many of which lie outside the reach of municipal water supply and sewerage. This poses challenges of access to safe water in adequate quantities for the inhabitants, while also contributing to the eutrophication (excessive increase in nutrients and minerals) of the Baltic Sea. The conversion of many of these houses into permanent residences and the impact of climate change on the precipitation pattern further aggravate the problem. Given this context, it is imperative to implement solutions that can sustainably address the water cycle gap in this coastal municipality. According to Swedish law and municipal regulations, this responsibility lies with the property owners, who can act individually or as collectives. A large variety of technical solutions exist in the market, and though not explicitly marketed as a category, many of these solutions can be described as 'nature-based.' This case study aimed to gain an understanding of the major opportunities, barriers and benefits related to nature-based solutions as a means for greywater treatment at a decentralised scale.

2.3. Application of the Framework to the Case Studies

Owing to the diverse nature of the seven case studies, the way in which the local researchers applied the framework varied. As has been mentioned, the framework was applied either retrospectively, meaning that the NBS had already been implemented, or it was applied to the NBS project at a specific project phase (Figure 2). Thus, the framework was applied at a defined moment in time under a static situation, rather than it being used as a dynamic tool running alongside the conception, design and implementation of the NBS. This research setting meant that it was not possible for an assessment of the same indicators before and after implementation to be made. Thus, the achievement of targets could be assessed in a qualitative or quantitative manner for those case studies that were already implemented, for example, by asking the affected community if they had seen or perceived changes.

For the context stage, information was gathered for each case study related to the project area and the type of affected settlement. Threats, opportunities, problems (and their scales), as well as the involvement of stakeholders, were mapped and recorded. For the implementation stage of the framework, the specific NBS intervention was described (for all case studies except the Norwegian one, which is still in the planning stage), both in terms of type and scale. Process indicators were chosen or developed to capture the resources invested and direct short-term results of the NBS. These indicators were assessed for those case studies that were already implemented, and estimates for required resources were given for those still in the development phase. Relevant stakeholders that were identified and mapped in the context stage were included in the assessment of the process indicators where possible. For the third stage of the framework—the results stage—result-based indicators were used. These could only be assessed for the case studies where the NBS were in the monitoring or evaluation stages to show how, or if, the NBS resulted in medium and/or long-term change.

The local researchers were given freedom in how to apply the framework so that it could be used as a tool to enhance their understanding of their case study. As each of the case studies had its own environmental, social and economic settings, this was important. This approach enabled learning not only about the specific case studies but also about the flexibility and applicability of the framework in a study setting. In addition, the approach inspired some innovation and variation in how the data were gathered. The methods used to develop and assess the indicators in the different case studies are summarised in Figure 3. Different methods were used, including consulting literature and reports, sending out questionnaires and carrying out surveys and interviews with stakeholders. In Brazil, interviews and meetings were conducted with relevant stakeholders who are currently working on monitoring and evaluating the implementation of the NBS project. In addition, reports and academic literature were consulted [29–33]. In Norway, the context

Water 2023, 15, 893 12 of 29

was assessed by drawing upon reports and publicly available databases. Certain process indicators, mainly the actors involved and their roles, could be assessed via discussions with the main Norwegian stakeholder involved at the site. In both South African case studies, the NBS was fully implemented at the time the study was conducted. In these case studies, a semi-structured interview was carried out with community members and implementers to assess the defined indicators. Feedback for specific interview questions was captured in a database, and all interviews were recorded for transcription. In Spain, data were gathered from academic literature, policy instruments, direct observation, interviews with various stakeholders, including citizens and surveys [51]. In the Swedish case studies, key municipal, private and community-level actors involved in the planning and implementation of NBS were identified, along with an analysis of relevant policy and planning documents. Thereafter, in-depth semi-structured interviews were carried out with the identified actors. In the Norrtälje case study (Sweden), interviews with local property owners (who are key actors in this NBS) were preceded by a survey administered to a larger group which helped identify a varied representation of actors. Given the fact that the researchers were able to select the indicators that were most suitable for their case studies and their settings, a direct quantitative comparison between indicators could not always be made. Further methodological details can be found in the NATWIP project handbook [52].

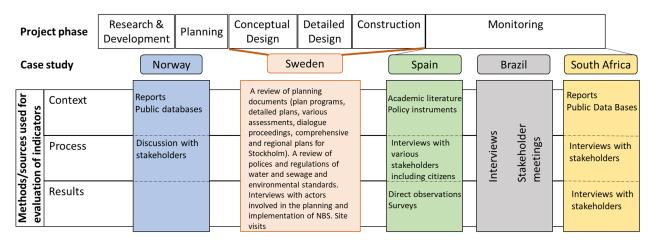


Figure 3. The way in which the case studies are distributed in terms of project phases and the methods used for the definition and evaluation of indicators.

3. Results and Discussion

3.1. Context Stage

The results of the first stage in the framework application describing the context of the case studies are summarised below in Table 3.

The information collected in the context stage of the framework (Table 3) demonstrates that NBS can be adopted as a solution for addressing a wide range of water-related challenges in peri-urban areas. Here the challenges were water excess or shortage as well as water quality degradation. The case studies were mostly at the local or neighbourhood scale, and this was also mirrored in the scale at which the effects of the NBS implementation were felt. The information collected showed that a wide range of actors may be involved with the NBS process, including government at local and national levels, industry, local businesses, civil society, and local communities. Ownership of NBS can be public (government) as well as private (local community). The case studies indicated a need for a more explicit emphasis on NBS within relevant policy frameworks. In many countries, there are overarching policies concerning water quality, though the link to NBS is more often felt on a smaller scale. The majority of case studies described social benefits arising, which were felt with recreation, physical and mental health improvements and social inclusion. The most common barriers to the adoption of NBS were seen as institutional, financial, political (governance), technical, as well as societal.

Table 3. Summary of the main information collected in the context stage of the framework.

Case Study/ Context Information	Brazil	Norway	South Africa-Genius of Space	South Africa- Dwars River	Spain	Sweden-Årstafältet	Sweden-Norrtälje
Location	Rio Claro	Skien	Langrug	Pniel	Barcelona	Årstafältet - Stockholm	Norrtälje
NBS type	Restoration and conservation of degraded land and native vegetation	Planned river opening, landscape alteration and leachate treatment	Green infrastructure (permeable paving, integrated grey water disposal points with tree and herb gardens)	Riparian rehabilitation through alien tree clearing and replanting of indigenous vegetation	Restoration including constructed wetlands and a riverside park	Blue and Green Infrastructure: Water ponds integrated in city parks	Variety of NBS for greywater treatment, e.g., infiltration with/ without biomodule, bio-treatment plant, greywater dam (wetland)
NBS scale	Local to municipal	Neighbourhood	Local	Neighbourhood	Municipal to National	Local to Regional	Individual property to Neighbourhood
NBS project phase	Monitoring	Research and development	Monitoring	Monitoring	Monitoring	Planning, conceptual design, detailed design and early construction of the city park and water ponds	Planning, design and monitoring
Supporting policy considered of relevance	Supporting policies for embarking on NBS include the forest code, the water resources and National Plan for the recovery of Nature Vegetation.	National planning guidelines highlight the importance of considering NBS	Lessons learnt from the NBS demonstration phase were used to facilitate policy learning [53] for other informal networks elsewhere.	At the local level there is the National Environmental Management Act 107 of 1998 through which penalties should be enforced for those who don't comply with the act (i.e. clearing invasive alien vegetation from their properties). In reality these penalties are poorly enforced.	European Water Framework Directive. National policy related to water quality including criteria for monitoring and evaluating the quality of surface water. Metropolitan support in the form of the proposed Urban Master Plan to enable and create a global green and blue infrastructure, which reinforces ecosystem functions, and functions for public use and leisure. Local via a document that integrates territorial concerns and the different aspects of the area.	The European Water Framework Directive is enforced in Sweden through Environmental Quality Norms (MKN in Swedish) and is written into the Swedish Environmental Act. The regional plan for Stockholm indirectly mentions NBS by highlighting the importance of innovations, green and blue infrastructure, circular and blue green cycles, and using ecosystem services. The Comprehensive plan of Stockholm mentions the intention to implement ecosystem services and green infrastructure. The Stockholm stormwater strategy promotes locally managed stormwater approaches. "A greener Stockholm" is a strategic document that discusses where nature can help with climate change and water issues such as storm water and floods However; the Water Services Act and accompanying documents as well as the Planning and Building Act and the Environmental Code are not coherent in supporting the NBS and stormwater strategy. The political budget sets a framework for NBS possibilities.	EU Water Framework Directive, the Baltic Sea Region Action Plan, the Environmental Code, 2000 enacted by the Swedish Parliament, 1992 Swedish Local Government Act. Though none of them explicitly mention NBS, the need and obligation of property owners to install sustainable solutions for wastewater/greywater treatment is evident.

 Table 3. Cont.

Case Study/ Context Information	Brazil	Norway	South Africa-Genius of Space	South Africa- Dwars River	Spain	Sweden-Årstafältet	Sweden-Norrtälje
Challenge and pressure addressed by the NBS	Water shortage, water is polluted which creates a health threat, reduced property value due to water pressures	Water excess due to climate change and pipes being unable to accommodate, leachate water becoming contaminated as it flows over the disused landfills and threatens water quality, ground stability when re-opening the river is a challenge	Water excess and water quality. Other challenges cited: lack of (and theft of) water related infrastructure, health issues due to water pollution, crime	Water shortage. Other pressures are related to social issues such as litter, drug and alcohol abuse	Water excess due to torrential rains as a result of climate chain. Water shortage as a result of Mediterranean dry conditions. Pollution in the form of moderate eutrophication and mineralisation.	Water excess, flooding risk and pollution of stormwater and run off reaching the recipient. The area is being developed via urbanisation / housing needs and the NBS needs to be able to tackle the increase in water due to more impervious surfaces	Degraded groundwater quality as well as eutrophication of the Baltic Sea caused by discharge of contaminated greywater into nature due to inefficient and/or inoperational decentralized greywater treatment systems. Also, water shortage during summer (dry period) due to over-withdrawal of groundwater.
Actors involved	Government at the municipal level and civil society.	Government at the municipal and national levels, industry and civil society	Government, industry, civil society, universities, other water related actors	Government, industry, civil society, universities, other water related actors	Government at the regional, municipal and local levels, water related actors, universities, industry and civil society	Government at the municipal, national and local levels, industry and civil society	Private property owners as individuals and collectives, companies producing NBS technologies, entrepreneurs who help install these systems, other private actors, government at municipal and county scales
Similar projects	One: Rio Claro Amphibians	None	The Water Hub (green infrastructure), Alien Clearing Programmes, Wetlands for water filtration	The Water Hub (green infrastructure), Alien Clearing Programmes, Wetlands for water filtration	None	Yes similar projects in Stockholm	Yes, in other coastal municipalities

 Table 3. Cont.

Case Study/ Context Information	Brazil	Norway	South Africa-Genius of Space	South Africa– Dwars River	Spain	Sweden-Årstafältet	Sweden-Norrtälje
Expected social benefits	Not described	The blue-green corridor is expected to have a positive effect on environmental identify, pathway for walking and cycling to be included along sections of the river, cultural heritage (buildings and monuments) along Kjørbekk, a restoration would be viewed positive, urban flooding can be an issue	Expected to support health and wellbeing through a reduction in runoff of grey water, and resultant reduction in health risk (through water-borne diseases). Job creation through the project was expected to improve gender equality within the community.	Expected to support recreation and well-being by providing an area for relaxing, swimming, walking/hiking, picnicking. Job creation through the project is expected to improve gender equality within the community.	Not described	The NBS are expected to safeguard the water quality and quantity in the recipient Årstaviken. Biodiversity increase in certain areas, added value caused by recreation and social inclusion	Compared to grey infrastructural solutions, NBS have higher aesthetic and recreational value, help maintain physical and mental health (directly and indirectly), and empower users through participation in sustainable environmental stewardship
Main challenges/barriers for NBS planning and implementation	Legal, financial, technical, political, and societal	Financial and societal	Institutional, financial, technical, and societal (governance)	Institutional, financial, technical, and societal (governance)	Institutional, financial, political, and societal	Institutional, organisational arrangement and technical	Financial, political, and societal (lack of awareness and education)
Ownership	Public (government), as well as private	Public/government	Public (government), as well as private	Public (government), as well as private	Public/government	Public/government	Private (property owners as individuals or collectives)
Scale of impacts	Currently local	Regional	Local	Local	Local and regional	Local and regional	Local and regional (Baltic Sea)

Water 2023, 15, 893 16 of 29

3.2. Process and Result Stages

Following the context, process and results stages of the framework, which cover the detailed planning and implementation, the evaluation and monitoring phases of the project can be assessed (see Figure 1). A full list of processes and results-based indicators in the framework, and additional indicators developed, is given in Tables 1 and 2. Of this list, input indicators are used to quantify and qualify the resources invested in the project and output indicators used to describe and quantify direct short-term results that arise because of the NBS. Result-based indicators provide information about the results of the implemented activities in the medium and long term and changes (direct or indirect and intentional or unintentional) resulting from the NBS. The most relevant input, output, outcome and impact indicators for each of the case studies were assessed according to the methods described in Section 2.3. Owing to the varying nature of the assessment process, standardised quantitative classification schemes were not always used. Despite this, the use of the framework rooted in the ToC and the indicators developed are considered suitable for this analysis. The European Commission has recently published a Practitioner Handbook entitled "Evaluating the impact of Nature-based solutions", which aims to provide detailed information to guide the development and implementation of an NBS monitoring and evaluation plan and the use of the NBS impact indicators presented as a query tool [54]. The handbook also contains a very comprehensive list of suggested indicators reflecting economic, environmental and social aspects of NBS implementations. These indicators draw on qualitative and quantitative methods of assessment, and there are many parallels with the indicators developed here.

The indicators selected for this study range from very specific project-related information to very general, descriptive assessments of the process and changes that were induced or realised by the project at the time when this study was carried out. In addition to the predefined indicators, some additional indicators were developed for specific case studies. For the Norwegian case study where the NBS had not been implemented, expected impacts were described for the result stage, and descriptions were by category rather than by indicator.

The indicators listed as environmental, both in the process and result stages of the framework (see Table 1), are mostly well established and can be measured in a quantitative manner. Tables 4 and 5 show the environmental indicators for the process and results stages of the framework and which case studies were able to obtain information to assess them. For example, water quality can be monitored by determining the concentration of specific chemicals and additional water parameters. Water quantity can also be measured. Yet, the application of the framework to the case studies shows that such data are not always readily available. A range of measures showing improvement in water quantity was only described in the three European case studies, and measures showing an improvement in water quality were only described for the Swedish and Spanish case studies. Two indicators describing water quantity (tourism and streamflow improvement) and three indicators describing water quality (pH, electric conductivity and total suspended solids) were considered relevant for the Brazilian case study. For both of the South African case studies, a list of ecosystem services was introduced as environmental indicators in the result stage and assessed by asking community members and implementers about their perceived improvement. This was because monitoring was not explicitly budgeted for as part of these NBS projects, and therefore no quantitative approaches could be used. Therefore, water quantity and quality were assessed in a qualitative manner by asking community members and implementers their perceptions about whether water provision and purification had improved following the project (roughly half of the respondents answered "yes" for both points in both projects). Monitoring the impacts of NBS in South Africa is not always explicitly budgeted for in implementation projects, and this is characteristic of many finance-constrained countries.

Table 4. Process-based environmental indicators according to whether each case study considered the indicator as relevant to be assessed (indicated with 'Y' for yes).

CATEGORY	Inputs/Outputs Indicators	Brazil	Norway	Spain	South Africa— Genius of Space	South Africa— Dwars River	Sweden— Årstafältet	Sweden— Norrtälje
	Number of seedlings planted	Y						
	Number of green roofs implemented							
	Number of roads recovered						ĽS	
	Area that received the green and blue infrastructure	Y		Y			ato	
	Survival rate of plants planted	Y				Y	lica	
	Area of alien trees cleared					Y	inc	
	Area of active rehabilitation			Y		Y	fic	
	Number of propagules planted					Y	specific indicators	
	Number of pipes installed							
	Compliance with health & safety plans?						lan	
	Greywater water disposal points constructed				Y		rather than	
	Vertical wetlands constructed				Y		her	
	Tree gardens (water filtering sites) constructed				Y		rat	
	Stormwater management (improved road surface with				Y		en :	
Interventions	permeable paving)				-		given	
	Collection and separation of household solid waste in				Y		કે દા	
	wheelie bins (compostables, recyclables, non-recyclables)				-		ior	
	Fabrication of ecomachines						ent	
	Number of water harvesting structures created and/or						N. S.	
	restored (e.g., lake, pond, tank)						nte	
	Number and types of watershed structures created						of i	
	and/or restored (e.g., gabion, checkdam, water						й С	
	absorption trench (WAT), etc.)						ottic	
	Number and area of encroachment cleared from water						iri	
	harvesting structures and their network						esc	
	Number and types of nature-based wastewater treatment			Y			ul d	Y
	units installed and/or renovated						ers	
	Wetlands			Y			general description of interventions	Y
	Water harvesting structures and their network						SU .	2/
	Infiltration facilities							Y
	Other: Reduction of critical water floods			Y				
	Other: Re-meandering of river			Y				

Table 5. Result-based environmental indicators according to whether each case study had data available to assess them (indicated with 'Y' for yes).

Category	Outcomes/Impacts Indicators	Brazil	Norway	South Africa— Genius of Space	South Africa— Dwars River	Spain	Sweden— Årstafältet	
	Recreational use Aesthetic improvement		Y Y			Y Y		Y Y
	Social/cultural values for ecosystems and biodiversity		Y			Y		Y
	Spiritual, symbolic and other interactions with natural environment		Ŷ			Ŷ		-
	Tourism (aquatic, farm, Forest)	Y				Y		
	Amount of standing water							
Measures (qualitative/quantitative)	Depth to groundwater		V			Y		
showing improvement (augmentation) of	Water Table Level Number of springs recharged		Y Y			Y Y	Y	
water quantity (groundwater,	Streamflow improved/revived	Y	Y			Y	ĭ	
surface water)	Other surface water bodies revived, e.g., pond, lake	•	1			1		
	Streamflow variation					Y		
	Reduction in groundwater abstraction for human use							
	Soil moisture (green water improvement)							
	Increased water availability Improved groundwater quality					Y		Υ
	Sediment load					1		1
	Turbidity							
	Dissolved oxygen concentration					Y		
	Nutrient (N, P) concentration					Y		Y
	Cyanobacteria bloom events					Y		
	Biochemical Oxygen Demand (BOD)					Y		
	Total coliforms Total nitrogen (Kjehldahl N)					ĭ		
	Nitrates					Y		
	Nitrite					Y		
	Nitrate & Nitrite combined							
	Ammonium					Y		
	Dissolved inorganic phosphate (PID)							
	Total dissolved phosphates (PTD) Heavy metals: (Nickel (Ni), Lead (Pb), Zinc (Zn))					Y		
	Pesticides: Chlorpyrifos μ g/l, Diazinon (ng/l), PCE (μ g/l), TCE (μ g/l)					Y		
	Dissolved organic carbon (DOC)					1		
	Dissolved inorganic carbon (DIC)							
Measures (qualitative/quantitative)	рН	Y				Y		
showing improvement/maintaining of	Cations SUM(cations): (sodium (Na), calcium (Ca), potassium (K), magnesium (Mg))					Y	Y	
water quality of both surface and groundwater	Anions SUM(anions); (carbonates (CO ₃), bicarbonates (HCO ₃), chlorides (Cl), Sulfates (SO ₄), nitrates (NO ₃)) Total hardness					Y Y		
and groundwater	Chlorophyll					1		
	Oils and greases							
	Salinity							
	Sodium (Na)							
	Potassium (K)					3/		
	Chlorides (Cl) Sulfates (SO_4)					Y		
	Electric conductivity (20 °C)							
	Electric conductivity (field)							

Table 5. Cont.

Potassi Present Hormo Antibic Surfact Chemi E. coli Virus Salmor Electric Phytop Colour Bioti I	iotics tants ical Oxygen Demand (COD) nella ic conductivity plankton Algae Indices of Environmental Quality (IBI) Suspended solids	Y Y				Y Y Y Y		Y
Presence Hormo Antibic Surfact Chemic E. coli Virus Salmor Electric Phytop Colour Biotic I	nce of aquatic macrophytes ones iotics itants ical Oxygen Demand (COD) nella ic conductivity plankton Algae r Indices of Environmental Quality (IBI)					Y Y Y		Y
Hormo Antibic Surfact Chemic E. coli Virus Salmor Electric Phytop Colour Biotic I	ones iotics rtants ical Oxygen Demand (COD) nella ic conductivity plankton Algae r Indices of Environmental Quality (IBI) Suspended solids					Y Y		Y
Antibio Surfact Chemi E. coli Virus Salmor Electric Phytop Colour Biotic I	iotics tants ical Oxygen Demand (COD) nella ic conductivity plankton Algae Indices of Environmental Quality (IBI) Suspended solids					Y		Y
Surfact Chemi E. coli Virus Salmor Electric Phytop Colour Biotic I	nella ic conductivity plankton Algae r Indices of Environmental Quality (IBI) Suspended solids					Y		Y
Chemis E. coli Virus Salmor Electric Phytop Colour Biotic I	nella ic conductivity plankton Algae r Indices of Environmental Quality (IBI) Suspended solids					Y		Υ
E. coli Virus Salmor Electric Phytop Colour Biotic I	nella ic conductivity plankton Algae r Indices of Environmental Quality (IBI) Suspended solids					Y		Y
Virus Salmor Electric Phytop Colour Biotic I	nella ic conductivity plankton Algae r Indices of Environmental Quality (IBI) Suspended solids							ĭ
Salmor Electric Phytop Colour Biotic I	ic conductivity plankton Algae r Indices of Environmental Quality (IBI) Suspended solids					Y		
Electric Phytop Colour Biotic I	ic conductivity plankton Algae r Indices of Environmental Quality (IBI) Suspended solids					Y		
Phytop Colour Biotic I	plankton Algae r Indices of Environmental Quality (IBI) Suspended solids					1		
Colour Biotic I	r Indices of Environmental Quality (IBI) Suspended solids	Y						
Biotic I	Indices of Environmental Quality (IBI) Suspended solids	Y						
Biotic	Suspended solids	Y				Y		
Total S						Ϋ́		
Coil Do	ETHEADIIIV		Y			_		
Soil Regulation and Maintenance Services Erosion	n prevention (% bare ground)		Y			Y	Y	
Food				Y	Y			
Water !	Provisioning			Y	Y			Y
Materia	ials			Y	Y			
Energy				Y	Y			
Genetic				Y	Y			
Medici				Y	Y			
Ornam				Y	Y			
	Purification			Y	Y			Y
	Regulation			Y	Y			Y
	uality Maintenance			Y	Y			
	uality Maintenance etention			Y Y	Y Y			
	te Regulation			Y	Y			
Pollina				Y	Y			
	ycle Maintenance			Y	Y			
	rical Control			Ŷ	Ŷ			
Recrea				Ŷ	Ŷ			Y
	e & Education			Y	Y			
Heritag				Y	Y			
Aesthe				Y	Y			Y
Symbo				Y	Y			
Diversi	sity Index		Y			Y		
Compo	osition (aquatic and terrestrial species)		Y			Y		
Presence	nce of bioindicators species (fauna and flora)	Y	Y			Y		
	at Connectivity (unitless)						Y	
Aquan	ic species richness					V		
	ntage of cover native vegetation					Y Y		
	ic organisms ntage of Invasive exotic vegetation		Y			Y Y		

Water 2023, 15, 893 20 of 29

Whilst many environmental aspects tend to be represented by a defined numerical parameter, social aspects—and the assessment of social and governance indicators—often rely on surveys or interviews. In a study setting such as the one here (used by the researchers in the NATWIP project), the impact of a (NBS) project on, for example, well-being or power struggles, can be investigated by asking survey participants about their perception of change related to these aspects. To assess these points during a project, it could be beneficial to provide guidelines that can support aspects such as survey scale, types of interview questions and format, especially whether these factors were to be assessed before and after implementation. Thus, awareness of data availability and the planning of data collection and assessment alongside the development of indicators is particularly important for these aspects. By considering and building in monitoring aspects at the start of an NBS project, the overall assessment and evaluation of the NBS implementation and results can be carried out both before and after implementation. Tables 6 and 7 show the social indicators for the process and results stages of the framework according to which case studies were able to compile data to assess them. Overall, there are more apparent data available for the social indicators for the case studies used here. This may be because the formulation of the social indicators allowed more room for interpretation and for the researchers to assess them in a more flexible manner. In addition, it may have been because it was possible for the researchers to ask questions to probe social indicators that applied to the before and after scenarios.

As for the environmental aspects, some economic indicators are well established and can be assessed in a quantitative manner, for example, the number of jobs or the training opportunities created through a project. However, especially if done retrospectively, data availability may be scarce, as can again be seen for the South African case studies where the evaluation of indicators was conducted with interviews. When carrying out the data collection for this study, it became apparent that many case studies had not measured and publicly reported specific data. For example, the indicator framed around jobs as: "jobs created directly/indirectly from the NBS project" was assessed by asking different stakeholders the following questions: "Did the project create new jobs in your community?", "Were you directly employed in the project?" and "Were jobs created indirectly through tourism?". In the Spanish case study, a numerical value was reported for the number of indirectly created jobs. There are many reasons for this difference in reporting that may be centred around financial, political and social support for the implementation of the NBS.

The comparison of the process-based environmental indicators (Table 4) shows that a wide variety of environmental indicators may be relevant for assessing the process of planning, designing, constructing and monitoring NBS. These generally tend to be case study specific. Among the process-based social indicators used for assessing the case studies (Table 6), expertise, skills and knowledge of the involved actors, as well as their personal values and attributes, were found to be universally significant for project management. Among governance-related social indicators, roles and responsibilities of involved actors, importance of power, and societal groups' role in the NBS at the different phases of planning cycle and its character as top down or bottom up were found to be universally relevant for assessment. Political support is yet another social indicator found to be critically important for all the case studies, being important for driving, planning and implementation of the NBS as well as for maintenance, monitoring and evaluation. Among the cultural indicators, identified societal/cultural values that are incorporated in the planning and design of NBS and identified awareness and educational programs for system users and relevant societal groups were found to be important in the majority of case studies. Indicators related to working culture were also found to be significant in most of the case studies, particularly the ones regarding conflictual/tension/collaborative interaction among actors involved and co-design.

Water **2023**, 15, 893 21 of 29

Table 6. Process-based social indicators according to whether each case study considered the indicator as relevant to be assessed (indicated with 'Y' for yes).

Category	Inputs/Outputs Indicators	Brazil	Norway	South Africa— Genius of Space	South Africa— Dwars River	Spain	Sweden— Årstafältet	Sweden— Norrtälje
Project Management (throughout all	Driving forces for the NBS project						Y	Y
stages: research and development,	The design of NBS						Y	Y
planning, pilot study, conceptual	Expertise, skills and knowledge of the involved actors	Y	Y	Y	Y	Y	Y	Y
design, construction and monitoring)	Personal values and attributes that facilitate the NBS process	Y	Y	Y	Y	Y	Y	Y
	Roles and responsibilities of involved actors	Y	Y	Y	Y	Y	Y	Y
Governance	Power	Y	Y	Y	Y	Y	Y	Y
	Societal groups' role in the NBS at the different phases of planning cycle and whether it is top down or bottom up		Y	Y	Y	Y	Y	Y
Political support	Political support and commitment for driving, planning and implementation of the NBS	Y	Y	Y	Y		Y	Y
	Political support and commitment after implementation of the NBS in maintenance, monitoring, evaluation phases	Y	Y	Y	Y			Y
	Identified societal/cultural values that are incorporated in the planning and designing of NBS		Y	Y	Y		Y	
Cultural/Awareness or educational	Activities/campaigns that are launched to support the socio-cultural approach/values within NBS		Y	Y				Y
Cultural/ Awareness of educational	Identified local knowledge that is incorporated in the planning and designing of NBS		Y	Y			Y	
	Identified awareness and educational programs for system users and relevant societal groups that are associated with the planning cycle processes of the NBS			Y			Y	Y
	Conflictual/tension/collaborative interaction among actors involved		Y	Y	Y	Y	Y	Y
Working Culture	Co-design			Y	Y		Y	Y
	Joint and integrated authorship of NBS Single/divided ownership of NBS					Y Y	Y	Y Y

Table 7. Result-based social indicators according to whether each case study considered the indicator as relevant to be assessed (indicated with 'Y' for yes).

Category	Outcomes/Impacts Indicators	Brazil	Norway	South Africa— Genius of Space	South Africa— Dwars River	Spain	Sweden— Årstafältet	Sweden— Norrtälje
Cultural	Environmental identity		Y	Y	Y	Y		Y
	Recreational values	Y	Y	Y	Y	Y	Y	Y
	Cultural values and practices		Y	Y	Y	Y		
Health and well being	Effects of water quality		Y	Y	Y	Y	Y	Y
	Effects of water supply		Y			Y		Y
Improving water-related social values and services	Equitable water access for daily use			Y	Y			Y
	Water availability for different productive uses			Y	Y	Y		Y
	Gender equity			Y	Y		Y	
	Crime			Y	Y			
	Social cohesion			Y	Y			
Social learning and institutionalisation	Policies related to NBS		Y	Y		Y	Υ	Y
Threats identified	Lack of legislation, absence from the state		Y	Y		Y	Y	Y
Opportunities identified	Labour, participatory community		Y	Y		Y	Y	Y

Water 2023, 15, 893 23 of 29

The comparison of result-based environmental indicators across the different case studies (Table 5) shows that these are case-specific and can relate to one or more of the following categories: qualitative/quantitative measures showing augmentation of water quantity, improvement/maintenance of water quality, soil regulation and maintenance services, ecosystem services, enhancing/conserving biodiversity. The comparison of result-based social indicators (Table 7) shows that under the category of cultural indicators, environmental identity, recreational values, as well as cultural values and practices were found to be almost universally relevant for assessment. Under the category of health and well-being, the effect of water quality was similarly found to be universally relevant. The social learning and institutionalisation category was found to be important for consideration, under which the existence of policies related to NBS was considered significant. Among threats, lack of legislation and lack of involvement from the state were found important, while among opportunities, labour and participatory community were most highlighted.

The above presentation of results demonstrates that the framework for planning and evaluation of NBS for water in peri-urban areas developed by de Lima et al. [18] is robust and yet flexible. In this study, the framework was successfully applied to seven different NBS projects located across the Global North and South. The case studies are at different phases of the project cycle, namely, planning, design, construction and monitoring/evaluation, and address a variety of water challenges.

The results also demonstrated the process that needs to be adopted for applying the framework to assess pragmatic NBS case studies. For example, for the context stage, information should be gathered in relation to the project area, the type of affected settlement, threats, opportunities, problems (and their scales) as well as the involvement of stakeholders. For the process and results stages of the framework, appropriate process-based and result-based indicators should be chosen/developed to capture the details. The framework should also be used in a flexible setting in order to allow each NBS project that uses the framework to develop specific indicators to use. It is also clear that making generalisations across such diverse case studies can be difficult. This must not be viewed as a negative point but should merely highlight the importance of ensuring that the framework used to assess a case study consists of relevant indicators in order that as much information as possible can be obtained.

3.3. Lessons Learnt

Per definition, NBS should bring about "co-benefits for health, the economy, society and the environment" (EC, 2015). Considering the interdependencies between challenges and our response to them, by working systemically, these co-benefits of NBS can be realised [55]. Indeed, it becomes apparent that NBS should be included in decisions taken related to water resources. The varied nature of the case studies presented here shows just how complex the design, implementation and monitoring processes for NBS projects in peri-urban areas can be. Indeed, the use of NBS in any area (be they urban or rural) can present challenges owing to the highly variable environmental, economic, social, cultural and health settings. This only serves to highlight the importance of ensuring the goals of the NBS match those of the local setting. Experts with different backgrounds, working in different sectors, must come together with practitioners working on the ground as well as other relevant stakeholders to facilitate a successful process [56,57]. Co-benefits become greater if, for example, economic feasibility can be linked to social improvements and environmental benefits can be linked to overall economic performance. In order to link these dimensions, it is important that experts with the correct backgrounds are bought together and work in close exchange with the local communities [53,58]. It is also crucial that the local community is involved in the development of the NBS as well as the indicators by which it will be evaluated [59], as their engagement will also bring about a sense of ownership and facilitate long-term success. Despite the diversity of the case studies, it is important to acknowledge that both quantitative and qualitative approaches that foster learning are needed. By identifying the positive aspects and longer-term benefits of NBS, Water 2023, 15, 893 24 of 29

it should be possible to show that, given time, the NBS may be able to provide a more economic and sustainable solution.

An important finding from the case studies in Brazil and South Africa (Dwars River) was that different understandings of the general principles, e.g., ecological principles, at play could be a barrier to an NBS project. For example, there are misperceptions of the universal value of trees [60]. Understanding the negative impacts of invasive alien trees on nature, water and fire risk in South Africa can empower communities to more constructively participate in NBS projects. Conversely, knowledge transfer in this area is a potential benefit of an NBS project [61]. The local people participating in the interviews carried out in South Africa stated that they would have benefited from training related to the ecological principles and the potential ecological benefits that could be achieved by implementing the NBS prior to the project start. This would also have given them an opportunity to reflect and comment on the chosen solution as well as the potential effects it might generate. Assuming all local actors have a good understanding of ecological principles or that their understanding is similar to the local implementers' applying the framework, may not hold true. Rather, language needs to be found that allows mutual exchange amongst project participants. Topics such as how natural systems work (e.g., ecological functions and ecosystem services), their value to society and different techniques that can be used to implement NBS lend themselves to training and education. Related to this is the way in which the data were collected, as using interviews to collect perceptions can be a very powerful process and one that other case studies may employ. By empowering people by giving them the possibility to share insights, resistance to the implementation of an NBS can be reduced as the advantages and disadvantages of the given NBS are contemplated and tested. Of importance from the economic side is that funding is often difficult to come by and even more difficult to maintain throughout the duration of an NBS project. Taking these aspects into consideration from the outset of the project was highlighted as being beneficial by the Norwegian and the Spanish case studies in order to be able to plan accordingly. The South African case studies noted sustainable funding for NBS to be a particular challenge. If diverse funding sources are targeted and flexible funding models are used to support the implementation of the NBS, outcomes could potentially be more positive. The Norwegian case study also identified the importance of linking economic benefits such as increase in property value to be reinvested in the development of the project as common goods [62] and the ability of the landscape to be able to resist natural climatic negative events to the implementation of NBS. By promoting positive economic benefits and the feasibility that are relevant in the specific case study country or region, a positive financing loop may be created and assessed [63].

Many countries in the global North are beginning to recognise the importance of NBS in policies at the local level. For example, in Norway, key government planning guidelines for adaptation encourage municipalities and counties to use NBS in their landuse and general planning processes. Indeed, in 2018, a requirement was introduced whereby municipalities must consider NBS, and if they are not chosen, they must justify why not [64] (Table 1). The policies detailed in Table 1 for Sweden, Spain and Brazil show that there are currently no specific policies for NBS and that the supporting policies identified address specific topics such as water quality. The connection of these topics is then captured in urban and regional plans, such as in the formulation of the Metropolitan Masterplan in Barcelona, in which the Besòs implementation is recognised as a key GI for the water cycle [51]. In Sweden, the interplay of policies that support water quality, climate change adaptation and GI is captured by the national and regional documents of relevance. Despite this, there is no coherent policy that is able to push system change towards NBS [65]. Working with NBS can reveal these interdependencies and lead to an increased understanding of the local situation and even to changes in, or the introduction of, new policies. For example, the processes around the Swedish case study, even if not implemented yet, have led to stricter regulation for stormwater management.

Water 2023, 15, 893 25 of 29

4. Conclusions

The framework designed by de Lima et al., [17] is an effective tool for considering a variety of case study contexts from around the world, both the Global South and North. The framework can be applied at any phase of an NBS project to develop and structure indicators that allow the NBS to be assessed in terms of whether the planned outcome and desired impact materialise. It can also be used to identify co-benefits and unintended consequences that might not have been foreseen, but that could inform future projects of the same kind or in a similar context. As a result, the use of the framework benefits the recognition of the implementation's advances, such as the change in context, the processes in place and the results obtained, as well as the specific arrangements, tools and perceptions that have supported, or are still needed for this purpose.

The clear diversity of the case studies used in this work shows that NBS projects designed in one context, for a specific purpose in a specific location, can not necessarily be transferred easily to another location and thus generalisations can be difficult to draw [66]. Each NBS project addresses a problem that is specific to the area where the NBS will be implemented and thus it must be designed to match the local environmental, socio-political and economic context. However, some similarities between diverse case studies exist. All of the case studies described here act on and/or are planned at a local or municipal governance level and participating actors and project ownership are mostly public and this indicates that the described NBS are of importance to their respective cities of implementation. It is also clear that these peri-urban projects are complex, as they deal with a multitude of interdependent inputs and effects and thus have to be overseen on a public level and revisited in time.

The importance of establishing multi-level collaboration and engagement at different governmental levels and with all stakeholders from the start of the project, has been repeatedly emphasised in the literature [67]. This is particularly true for building a ToC, as involving the affected people in the development of a desired future as well as the path to it will ensure more active involvement during implementation and evaluation and stronger identification with the project in general. The integration of quantitative data and qualitative descriptions by various stakeholders can help us to understand the complex interrelations that can hinder or support the development and implementation of an NBS as well as potential feedback loops [68]. In the current study, the description of the process carried out in most of the discussed case studies was stated as "top down" (apart from one South African case study—Genius of Space), which stands somewhat in contrast to this idea of co-design. These findings suggest that there is still a way to go until inclusive, participatory processes are established around NBS interventions. Overall, it is important to remember that even if not directly transferrable, a consistent framework allows for mutual learning.

It is also worth considering the broad experience that different parts of the world have with NBS, both in terms of implementation and monitoring. The Global Environment Facility (GEF) is a multilateral fund dedicated to confronting biodiversity loss, climate change, pollution and strains on land and ocean health and GEF has vast experience in monitoring water projects. GEF's work focusing on marine and freshwater ecosystems and their conservation and management involves a strong element of monitoring. The United States Agency for International Development is another organisation leading with experience related to the use of NBS for water management. Learning from such organisations is of great benefit.

Author Contributions: Conceptualisation: S.E.H. and L.v.d.T.; methodology: S.E.H., L.v.d.T., A.J.R., K.J.E., A.P.M.d.L., A.F.R., A.E.L., N.A.R.-A., E.R.B., L.S., N.S. and A.M.P.O.; formal analysis: S.E.H., L.v.d.T., A.J.R., K.J.E., A.P.M.d.L., A.F.R., A.E.L., N.A.R.-A., E.R.B., L.S., N.S. and A.M.P.O.; investigation; S.E.H., L.v.d.T., A.J.R., K.J.E., A.P.M.d.L., A.F.R., A.E.L., N.A.R.-A., E.R.B., L.S., N.S. and A.M.P.O.; resources: S.E.H., L.v.d.T., A.J.R., K.J.E., A.P.M.d.L., A.F.R., A.E.L., N.A.R.-A., E.R.B., L.S., N.S. and A.M.P.O.; writing—original draft preparation, S.E.H. and L.v.d.T., writing—review and editing S.E.H., L.v.d.T., A.J.R., K.J.E., A.P.M.d.L., A.F.R., A.E.L., N.A.R.-A., E.R.B., L.S., N.S. and

Water 2023, 15, 893 26 of 29

A.M.P.O.; project administration: S.E.H.; funding acquisition: N.S. All authors have read and agreed to the published version of the manuscript.

Funding: The authors would like to thank the European Commission and the Research Council of Norway (RCN-project number 300560), Swedish Research Council for Sustainable Development (FORMAS-project number 2018-02777), the Water Research Commission (WRC) in South Africa (Project: 2019/2020-00034) and Spain Ministry of Science and Innovation (MCIU/AEI/FEDER) (PCI2019- 103674,2019), for funding the research in the frame of the collaborative international consortium NATWIP financed under the 2018 Joint Call of theWaterWorks2017 ERA-NET Cofund. This ERA-NET is an integral part of the activities developed by the Water JPI. We also acknowledge the International Institute for Sustainability for providing an in-kind contribution to this research. We also acknowledge that AEL received a grant from the Newton Advanced Fellowship (NAF/R2/18676), CAPES (001), CNPQ (308536/2018-5), FAPERJ (E-26/202.680/2018).

Institutional Review Board Statement: Not applicable.

Informed Consent Statement: Not applicable.

Data Availability Statement: All data will be made available on request.

Conflicts of Interest: The authors declare no conflict of interest.

References

1. European Commission. *Towards an EU Research and Innovation Policy Agenda for Nature-Based Solutions & Re-Naturing Cities*; European Commission: Brusels, Belgium, 2015; ISBN 978-92-79-46051-7.

- Seddon, N.; Chausson, A.; Berry, P.; Girardin, C.A.J.; Smith, A.; Turner, B. Understanding the Value and Limits of Nature-Based Solutions to Climate Change and Other Global Challenges. *Philos. Trans. R. Soc. B Biol. Sci.* 2020, 375, 20190120. [CrossRef] [PubMed]
- 3. Rebelo, A.; du Plessis, N.S.; Esler, K.J. A Systematic Review of the Benefits of Water-Related Nature-Based Solutions in the Peri-Urban: A Global South Perspective. *Under Review*.
- 4. Ramírez-Agudelo, N.A.; Porcar Anento, R.; Villares, M.; Roca, E. Nature-Based Solutions for Water Management in Peri-Urban Areas: Barriers and Lessons Learned from Implementation Experiences. *Sustainability* **2020**, *12*, 9799. [CrossRef]
- 5. Rebelo, A.J.; Holden, P.B.; Esler, K.; New, M.G. Benefits of Water-Related Ecological Infrastructure Investments to Support Sustainable Land-Use: A Review of Evidence from Critically Water-Stressed Catchments in South Africa. R. Soc. Open Sci. 2021, 8, 201402. [CrossRef] [PubMed]
- 6. Pörtner, H.-O.; Roberts, D.C.; Tignor, M.; Poloczanska, E.S.; Mintenbeck, K.; Alegría, A.; Craig, M.; Langsdorf, S.; Löschke, S.; Möller, V.; et al. Climate Change 2022: Impacts, Adaptation, and Vulnerability. Contribution of Working Group II to the Sixth Assessment Report of the Intergovernmental Panel on Climate Change. 2022. Available online: https://report.ipcc.ch/ar6wg2/(accessed on 20 November 2022).
- 7. Calliari, E.; Staccione, A.; Mysiak, J. An Assessment Framework for Climate-Proof Nature-Based Solutions. *Sci. Total Environ.* **2019**, *656*, 691–700. [CrossRef]
- 8. Dumitru, A.; Frantzeskaki, N.; Collier, M. Identifying Principles for the Design of Robust Impact Evaluation Frameworks for Nature-Based Solutions in Cities. *Environ. Sci. Policy* **2020**, *112*, 107–116. [CrossRef]
- 9. Wickenberg, B.; McCormick, K.; Olsson, J.A. Advancing the Implementation of Nature-Based Solutions in Cities: A Review of Frameworks. *Environ. Sci. Policy* **2021**, *125*, 44–53. [CrossRef]
- 10. Langergraber, G.; Castellar, J.A.C.; Andersen, T.R.; Andreucci, M.-B.; Baganz, G.F.M.; Buttiglieri, G.; Canet-Martí, A.; Carvalho, P.N.; Finger, D.C.; Griessler Bulc, T.; et al. Towards a Cross-Sectoral View of Nature-Based Solutions for Enabling Circular Cities. *Water* 2021, 13, 2352. [CrossRef]
- 11. Holmberg, J.; Robert, K.-H. Backcasting—A Framework for Strategic Planning. *Int. J. Sustain. Dev. World Ecol.* **2000**, *7*, 291–308. [CrossRef]
- 12. Dreborg, K.H. Essence of Backcasting. Futures 1996, 28, 813–828. [CrossRef]
- 13. Innocenti, U.O. of R.- Theory of Change: Methodological Briefs Impact Evaluation No. 2. Available online: https://www.unicef-irc.org/publications/747-theory-of-change-methodological-briefs-impact-evaluation-no-2.html (accessed on 13 October 2022).
- 14. Theory of Change Workbook: A Step-by-Step Process for Developing or Strengthening Theories of Change | USAID Learning Lab. Available online: https://usaidlearninglab.org/resources/theory-change-workbook-step-step-process-developing-or-strengthening-theories-change (accessed on 17 February 2023).
- 15. Sowińska-Świerkosz, B.; García, J. What Are Nature-Based Solutions (NBS)? Setting Core Ideas for Concept Clarification. *Nat.-Based Solut.* **2022**, 2, 100009. [CrossRef]
- 16. Rogers, P. Theory of Change. Methodological Briefs Impact Evaluation No. 2. UNICEF. 2014. Available online: https://www.entwicklung.at/fileadmin/user_upload/dokumente/evaluierung/theory_of_change/unicef_theory_of_change.pdf (accessed on 16 October 2022).

Water 2023, 15, 893 27 of 29

17. Arlati, A.; Rödl, A.; Kanjaria-Christian, S.; Knieling, J. Stakeholder Participation in the Planning and Design of Nature-Based Solutions. Insights from CLEVER Cities Project in Hamburg. *Sustainability* **2021**, *13*, 2572. [CrossRef]

- 18. de Lima, A.P.M.; Rodrigues, A.F.; Latawiec, A.E.; Dib, V.; Gomes, F.D.; Maioli, V.; Pena, I.; Tubenchlak, F.; Rebelo, A.J.; Esler, K.J.; et al. Framework for Planning and Evaluation of Nature-Based Solutions for Water in Peri-Urban Areas. *Sustainability* **2022**, 14, 7952. [CrossRef]
- 19. Mortoja, M.G.; Yigitcanlar, T. How Does Peri-Urbanization Trigger Climate Change Vulnerabilities? An Investigation of the Dhaka Megacity in Bangladesh. *Remote Sens.* **2020**, *12*, 3938. [CrossRef]
- 20. Spyra, M.; La Rosa, D.; Zasada, I.; Sylla, M.; Shkaruba, A. Governance of Ecosystem Services Trade-Offs in Peri-Urban Landscapes. *Land Use Policy* **2020**, *95*, 104617. [CrossRef]
- 21. Peri-Urban Futures: Scenarios and Models for Land Use Change in Europe | SpringerLink. Available online: https://link.springer.com/book/10.1007/978-3-642-30529-0 (accessed on 13 October 2022).
- 22. GIZ; UNEP-WCMC; FEBA. *Guidebook for Monitoring and Evaluating Ecosystem-Based Adaptation Interventions*; Deutsche Gesellschaft Für Internationale Zusammenarbeit (GIZ) GmbH: Bonn, Germany, 2020; Available online: https://www.Adaptationcommunity. Net/Download/ME-Guidebook_EbA.Pdf (accessed on 20 January 2020).
- 23. Hale, S.E.; Folde, M.S.; Melby, U.H.; Sjødahl, E.U.; Smebye, A.B.; Oen, A.M.P. From Landfills to Landscapes—Nature-Based Solutions for Water Management Taking into Account Legacy Contamination. *Integr. Environ. Assess. Manag.* **2022**, *18*, 99–107. [CrossRef]
- 24. Ramírez-Agudelo, N.A.; de Pablo, J.; Roca, E. Exploring Alternative Practices in Urban Water Management through the Lens of Circular Economy–A Case Study in the Barcelona Metropolitan Area. *J. Clean. Prod.* **2021**, 329, 129565. [CrossRef]
- 25. Suleiman, L. Blue Green Infrastructure, from Niche to Mainstream: Challenges and Opportunities for Planning in Stockholm. *Technol. Forecast. Soc. Chang.* **2021**, *166*, 120528. [CrossRef]
- 26. Suleiman, L.; Olofsson, B.; Saurí, D.; Palau-Rof, L.; García Soler, N.; Papasozomenou, O.; Moss, T. Diverse Pathways—Common Phenomena: Comparing Transitions of Urban Rainwater Harvesting Systems in Stockholm, Berlin and Barcelona. *J. Environ. Plan. Manag.* 2020, 63, 369–388. [CrossRef]
- 27. du Plessis, N.S.; Rebelo, A.J.; Richardson, D.M.; Esler, K.J. Guiding Restoration of Riparian Ecosystems Degraded by Plant Invasions: Insights from a Complex Social-Ecological System in the Global South. *Ambio* **2022**, *51*, 1552–1568. [CrossRef]
- 28. Paiva, R.D.P.; Coelho, R.C. The Program "Produtor de Água e Floresta" in Rio Claro/RJ as a Tool for Environmental Management: The Profile and Environmental Awareness of Participant Producers. *Desenvolv. E Meio Ambiente* **2015**, 33, 51–62.
- 29. Ruiz, M. *Pagamento Por Serviços Ambientais*: *Da Teoria à Pratica*; ITPA: Rio Claro, Brazil, 2015; pp. 1–180. ISBN 9788569611004. Available online: http://www.inea.rj.gov.br/cs/groups/public/@inter_digat_geget/documents/document/zwew/mtew/~edisp/inea0110596.pdf (accessed on 3 January 2023).
- 30. Fidalgo, E.C.C.; Prado, R.B.; Turetta, A.P.D.; Schuler, A.E. Manual Para Pagamento Por Serviços Ambientais Hídricos: Seleção de Áreas e Monitoramento; Embrapa: Brasília, Brazil, 2017; p. 80.
- 31. de Lima, A.P.M.; Prado, R.B.; Latawiec, A.E. Payment for Water-Ecosystem Services Monitoring in Brazil. *Rev. Ambient. Água* **2021**, *16*. [CrossRef]
- 32. Turetta, A.P.D.; Fidalgo, E.C.C.; Prado, R.B.; Schuler, A.E.; Coutinho, H.L.D.C. Participatory Assessment to Define Indicators for Monitoring Water-Based Payment of Ecosystem Services Programs in Brazil. *Rev. Ambient. Água* 2022, 17. [CrossRef]
- 33. The Nature Conservancy Brasil The Nature Conservancy Brasil, Annual Report, 29p, 2020. Available online: https://www.tnc.org.br/content/dam/tnc/nature/en/documents/brasil/tnc-relatorioanual2020-en.pdf (accessed on 16 December 2022).
- 34. Petry Case Study 6- Guandu, Brazil in: Bridging Theory and Practice for Hydrologic Monitoring in Water Funds. 2015. Available online: https://naturalcapitalproject.stanford.edu/sites/g/files/sbiybj9321/f/publications/study-cases-monitoreo-hidrico-water-funds_1.pdf (accessed on 18 October 2022).
- 35. Santasusagna Riu, A. La Gestion Des Cours d'eau Dans La Barcelone Métropolitaine (Espagne): Les Enjeux de La Valorisation Des Espaces Fluviaux Du Llobregat et Du Besòs. *Sud-Ouest Européen [En Ligne]* **2019**, 47, 11–23. [CrossRef]
- 36. Pol Masjoan, M.; Alarcón i Puerto, A.; Pugi i Pons, F. Recuperación Medioambiental Del Tramo Final Del Río Besòs. *Rev. Del Col. Of. Ing. Caminos Canales Y Puertos*. 1999, pp. 80–85. Available online: http://hispagua.cedex.es/sites/default/files/hispagua_articulo/op/46/op46_8.htm#introduccion (accessed on 3 November 2022).
- 37. Antón-Alonso, F.; Porcel, S. La Vulnerabilitat Urbana a Barcelona. *Papers Regió Metropolitana Barcelona Territori Estratègies Planejament* **2021**, *63*, 50–67.
- 38. Consorci Besòs Agenda Besòs. 2017. Available online: https://consorcibesos.cat/documents-agenda-besos/ (accessed on 6 September 2022).
- 39. Stellenbosch Municipality. Langrug Settlement Enumeration Report Informal Settlement Network; Stellenbosch Municipality Langrug Community Leadership and Community Organisation Resource Centre: Stellenbosh, South Africa, 2011.
- 40. Cameron, K.J. A Bio-Indicator Assessment towards the Rehabilitation of the Stiebeuel River; University of Cape Town: Franschhoek, South Africa, 2018.
- 41. Olsson, B. Health Impact in Children of a Water and Sanitation Intervention in the Langrug Informal Settlement; Uppsala University: Western Cape, South Africa, 2019.
- 42. Cameron, K. A Bio-Indicator Assessment towards the Rehabilitation of the Stiebeuel River. Master's Thesis, Faculty of Humanities, Franschhoek, South Africa, 2019.

Water 2023, 15, 893 28 of 29

43. Armitage, N.P.; Winter, K.; Spiegel, A.; Kruger, E. Community-Focused Greywater Management in Two Informal Settlements in South Africa. *Water Sci. Technol.* **2009**, *59*, 2341–2350. [CrossRef]

- 44. Carden, K.; Winter, K.; Spiegel, A.; Armitage, N. Approaching Community-Level Greywater Management in Non-Sewered Settlements in South Africa. Access to Sanitation and Safe Water-Global Partnerships and Local Actions. In Proceedings of the 33rd WEDC International Conference, Accra, Ghana, 7–11 April 2008; pp. 150–153.
- 45. Muniz, E. A Proposed Sustainable Sanitation System for the Zwelitsha Section of Langrug Informal Settlement in Stellenbosch Municipality South Africa. Ph.D. Thesis, Worcester Polytechnic Institute, Worcester, MA, USA, 2013.
- 46. Wolfaart, G. A Case Study of Transdisciplinarity and Biomimicry: The Restoration of Water Systems Using Eco-Machines within the Informal Berg River Community. Ph.D. Thesis, Stellenbosch University, Stellenbosch, South Africa, 2017.
- 47. Department of Environmental Affairs and Development Planning. Final Report Implementation of the Genius of Space Project. Cape Town, South Africa. 2018. Available online: https://www.westerncape.gov.za/dept/eadp (accessed on 1 February 2023).
- 48. Le Maitre, D.C.; Versfeld, D.; Chapman, R. The Impact of Invading Alien Plants on Surface Water Resources in South Africa: A Preliminary Assessment. *Water Res. Comm.* **2000**, *26*, 397–408.
- 49. Rebelo, A.J.; Holden, P.B.; Hallowes, J.; Eady, B.; Cullis, J.D.S.; Esler, K.J.; New, M.G. The Hydrological Impacts of Restoration: A Modelling Study of Alien Tree Clearing in Four Mountain Catchments in South Africa. *J. Hydrol.* **2022**, *610*, 127771. [CrossRef]
- 50. Stockholm City-Development Office. Omledning Av Vatten Från Årstafältet. Valla å, Och Valla Dam B.57, Slutrapport. 2008. Available online: https://miljobarometern.stockholm.se/content/docs/vp/ars/Slutrapport_restaurering_Arstabacken.pdf (accessed on 2 February 2023).
- 51. Ramírez-Agudelo, N.A.; Badia, M.; Villares, M.; Roca, E. Assessing the Benefits of Nature-Based Solutions in the Barcelona Metropolitan Area Based on Citizen Perceptions. *Nat.-Based Solut.* **2022**, *2*, 100021. [CrossRef]
- 52. Rebelo, A.; Esler, K.; Singh, N. Nature-based solutions for water in the peri-urban: A handbook for practitioners. 2022. [CrossRef]
- 53. Raymond, C.M.; Frantzeskaki, N.; Kabisch, N.; Berry, P.; Breil, M.; Nita, M.R.; Geneletti, D.; Calfapietra, C. A Framework for Assessing and Implementing the Co-Benefits of Nature-Based Solutions in Urban Areas. *Environ. Sci. Policy* **2017**, 77, 15–24. [CrossRef]
- 54. Directorate-General for Research and Innovation (European Commission). *Evaluating the Impact of Nature-Based Solutions: A Handbook for Practitioners*; Publications Office of the European Union: Luxembourg, 2021; ISBN 978-92-76-22821-9.
- 55. Principles for Urban Nature-Based Solutions | SpringerLink. Available online: https://link.springer.com/article/10.1007/s13280 -021-01685-w (accessed on 19 October 2022).
- 56. Adem Esmail, B.; Cortinovis, C.; Suleiman, L.; Albert, C.; Geneletti, D.; Mörtberg, U. Greening Cities through Urban Planning: A Literature Review on the Uptake of Concepts and Methods in Stockholm. *Urban For. Urban Green.* **2022**, 72, 127584. [CrossRef]
- 57. Sitas, N.; Reyers, B.; Cundill, G.; Prozesky, H.E.; Nel, J.L.; Esler, K.J. Fostering Collaboration for Knowledge and Action in Disaster Management in South Africa. *Curr. Opin. Environ. Sustain.* **2016**, *19*, 94–102. [CrossRef]
- 58. Biggs, R.; Clements, H.S.; Cumming, G.S.; Cundill, G.; de Vos, A.; Hamann, M.; Luvuno, L.; Roux, D.J.; Selomane, O.; Blanchard, R.; et al. Social-Ecological Change: Insights from the Southern African Program on Ecosystem Change and Society. *Ecosyst. People* **2022**, *18*, 447–468. [CrossRef]
- 59. Stakeholders' Engagement on Nature-Based Solutions: A Systematic Literature Review. Available online: https://www.mdpi.com/2071-1050/12/2/640 (accessed on 19 October 2022).
- 60. Bond, W.J.; Stevens, N.; Midgley, G.F.; Lehmann, C.E.R. The Trouble with Trees: Afforestation Plans for Africa. *Trends Ecol. Evol.* **2019**, *34*, 963–965. [CrossRef] [PubMed]
- 61. Nesshöver, C.; Assmuth, T.; Irvine, K.N.; Rusch, G.M.; Waylen, K.A.; Delbaere, B.; Haase, D.; Jones-Walters, L.; Keune, H.; Kovacs, E.; et al. The Science, Policy and Practice of Nature-Based Solutions: An Interdisciplinary Perspective. *Sci. Total Environ.* 2017, 579, 1215–1227. [CrossRef] [PubMed]
- 62. Wild, T.C.; Henneberry, J.; Gill, L. Comprehending the Multiple 'Values' of Green Infrastructure–Valuing Nature-Based Solutions for Urban Water Management from Multiple Perspectives. *Environ. Res.* **2017**, *158*, 179–187. [CrossRef]
- 63. Nika, C.E.; Gusmaroli, L.; Ghafourian, M.; Atanasova, N.; Buttiglieri, G.; Katsou, E. Nature-Based Solutions as Enablers of Circularity in Water Systems: A Review on Assessment Methodologies, Tools and Indicators. *Water Res.* **2020**, *183*, 115988. [CrossRef]
- 64. Miljødepartementet, K. Statlige Planretningslinjer for Klima-og Energiplanlegging og Klimatilpasning. Available online: https://www.regjeringen.no/no/dokumenter/statlige-planretningslinjer-for-klima--og-energiplanlegging-og-klimatilpasning/id2 612821/ (accessed on 28 October 2022).
- 65. Swedish Environment Protection Agency (SEPA). *To Develop Action Plans for Green Infrastructure*; Swedish Environment Protection Agency (SEPA): Stockholm, Sweden, 2022.
- Slingsby, J.A. Forest Restoration or Propaganda? The Need for Transparency and Openness Promotion (TOP) Scores to Uphold Research Integrity. S. Afr. J. Sci. 2020, 116, 1–4. [CrossRef]

Water 2023, 15, 893 29 of 29

67. Foxon, T.J.; Reed, M.S.; Stringer, L.C. Governing Long-Term Social–Ecological Change: What Can the Adaptive Management and Transition Management Approaches Learn from Each Other? *Environ. Policy Gov.* **2009**, *19*, 3–20. [CrossRef]

68. Gómez Martín, E.; Giordano, R.; Pagano, A.; van der Keur, P.; Máñez Costa, M. Using a System Thinking Approach to Assess the Contribution of Nature Based Solutions to Sustainable Development Goals. *Sci. Total Environ.* **2020**, 738, 139693. [CrossRef]

Disclaimer/Publisher's Note: The statements, opinions and data contained in all publications are solely those of the individual author(s) and contributor(s) and not of MDPI and/or the editor(s). MDPI and/or the editor(s) disclaim responsibility for any injury to people or property resulting from any ideas, methods, instructions or products referred to in the content.